Record Rabbit activity in RabbitScan

# Are Wild Rabbits causing problems in your local area?

### **Record information into RabbitScan to help protect farmers** and biodiversity.

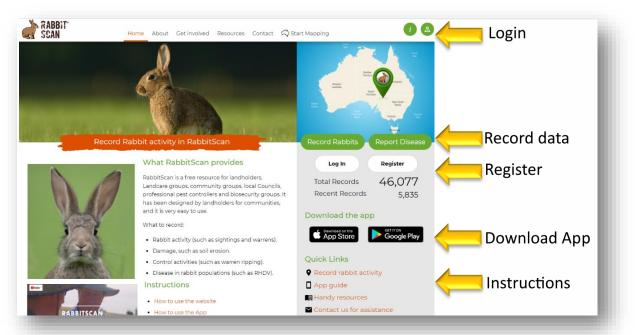
RabbitScan is a free community resource for monitoring, mapping and managing wild rabbits. People are using RabbitScan to record wild rabbit activity and coordinate local control programs. It can be used by landholders, community groups, local government, pest controllers and biosecurity organisations. Please read the instructions below to use the website, map and Phone App. Please print this information as needed.

#### How to use the website - www.rabbitscan.org.au

The RabbitScan website contains everything you need to know about using the resource, plus a helpful glovebox guide. The following link contains instructions on how to use the website, including how to add a new record, view your own records, and how to view record from members in your local landholder group.

https://www.feralscan.org.au/rabbitscan/pagecontent.aspx?page=rabbit howtousethewebsite

### Website features



## How to use the Mobile App

The FeralScan App is available to download free-of-charge from the AppStore and Google play store. It can be used by anyone to record information about wild rabbits anywhere, including areas <u>without</u> mobile reception. You can record sightings and evidence of wild rabbits, damage, and control actions. To find out how to use the App – please read:

https://www.feralscan.org.au/rabbitscan/pagecontent.aspx?page=rabbit howtousetheapp

#### **Download the App**

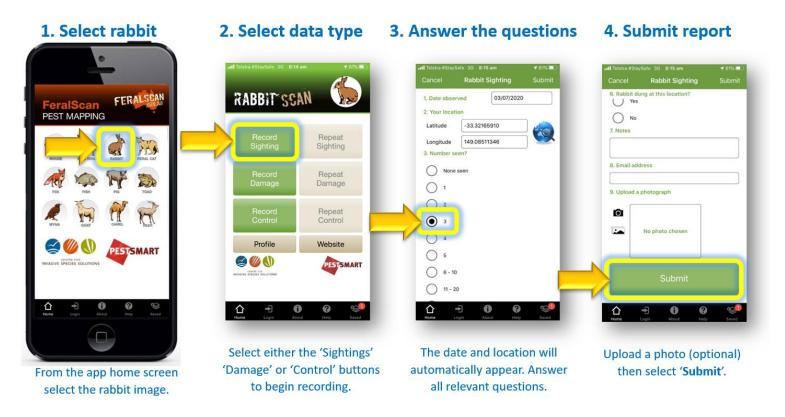




Refer to these simple instructions when using the App to record wild rabbit sightings, damage or control actions. These are available on the Website.

How to record wild rabbit sightings or activity

#### **Recording rabbit information in 4 simple steps**



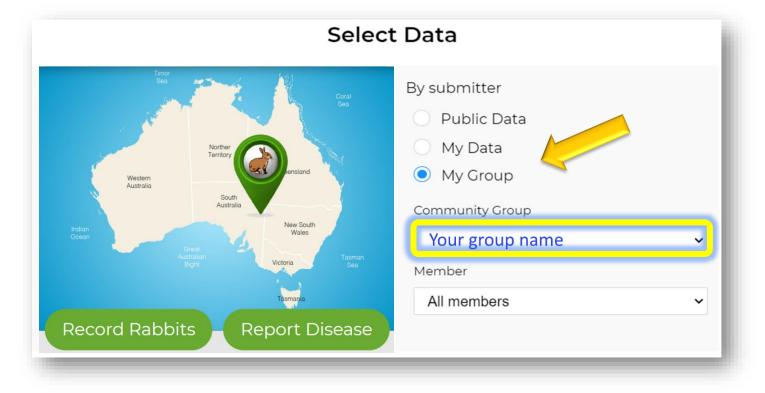
### Helpful rabbit management resources

https://www.feralscan.org.au/rabbitscan/pagecontent.aspx?page=rabbit\_handyresources

### How to view data from your entire group

If you are part of a Private Group using FeralScan, you can view all the records from members of the Group on the map. Follow the steps below.

- 1. Open the website, and Login
- 2. Open the Map
- 3. Click on 'Select Data'
- 4. Select your group name, and 'View on Map'



### **Contact us for assistance**



The FeralScan coordinators (Peter West and Emma Sawyers) are available to provide assistance and informal training sessions (online or face-to-face) to you and your local community.

Please contact the coordinators via <u>feralscan@feralscan.org.au</u> or phone 0407 622 191







